







## POTTERS MILLS GAP

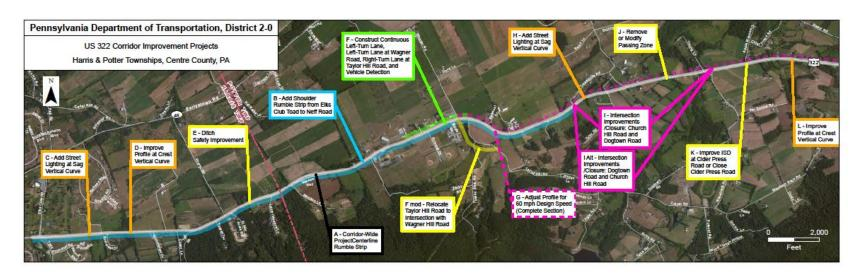
## TRANSPORTATION PROJECT POTTER TOWNSHIP, CENTRE COUNTY

May 8, 2013
PROJECT INTRODUCTION



## SR 322 Focus-

#### **Continuation of Safety Improvements**







## **Project Overview**

#### Purpose

 Improve safety, reduce congestion, enhance mobility and alleviate access concerns

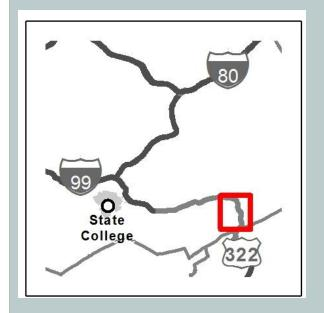
#### Project Information


- o MPMS#: 96706
- o S.R. 0322, Section PMG
- O Centre / Mifflin County line to west of S.R. 0322 / PA 144 intersection

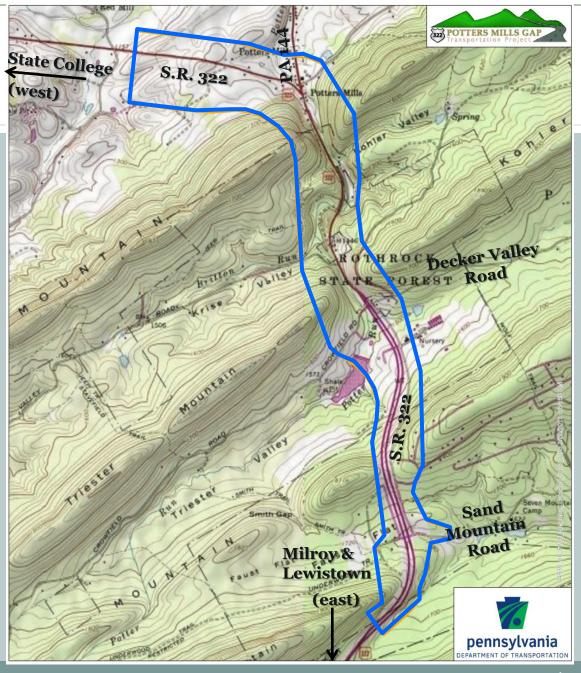




# **Project Location Map**









#### Safety

Higher than statewide <u>average crash</u>
 rates & fatality rates

 SR 322 horizontal curve & SR 144 skewed alignment

 Congestion and traffic speeds through SR 322/SR144 intersection.

- Westbound merge point traffic conflicts
- Sand Mountain Road and Decker Valley Road
- Area of falling rock





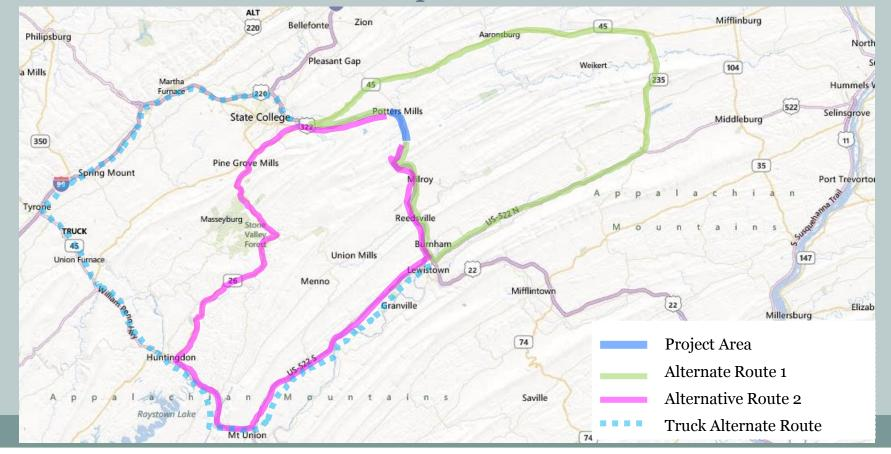
- Safety & Access
  - Decker Valley Road and Sand Mountain Road
    - × At-grade intersection on limited access highway (driver expectations)
    - ➤ Decker Valley additional complication with merge point







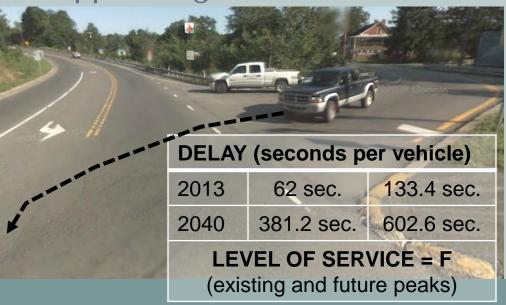
- Safety & Mobility
  - No good alternate route during incidents
  - Consistent Customer Complaints

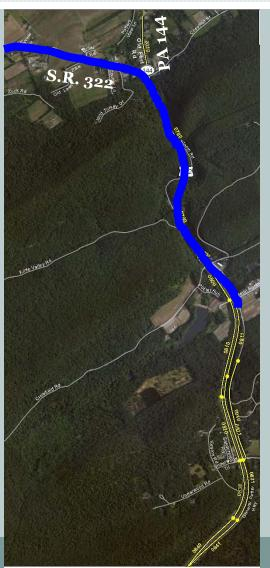




#### Congestion

- Congestion and mobility concerns caused by slow moving vehicles and traffic volumes
- Substantial delay for left turns from SR 144 to SR 322 eastbound







## Project Overview – Preliminary Needs

- Safety, access and mobility concerns exist due to:
  - Higher than average crash and fatality rates
  - Alignment, congestion & speeds through SR 322/SR 144 intersection
  - At-grade intersection conflict points and inconsistent driver expectations on a limited access facility
  - Area of falling rock
  - Frequent Roadway Closures due to inclement weather and traffic related incidents
- Congestion
  - o Delay in SR 322 two-lane section and at SR 322/SR 144 intersection



## Project Overview – Logical Termini

#### Western terminus

- o Approximately 3,000 feet west of the S.R. 322 / PA 144 intersection
- Eastern terminus
  - Centre/MifflinCounty line





## Project Overview – Independent Utility

- Improvements will address:
  - Specific safety needs
  - Congestion needs related to truck volume and operating speeds
- Improvements serve a purpose:
  - Does not create need for additional improvements
  - Does not preclude foreseeable future improvements
  - O Does not create a "loaded gun" situation



### Current Studies – Traffic Analysis

- Existing Annual Average Daily Traffic (AADT):
  - o 11, 459 to 13,852 vehicles per day
  - o 17 percent trucks (3,200 trucks per day)
- Traffic data collection and analysis
  - Intersection manual counts
  - Automatic Traffic Recorders
  - Slow vehicle delay analysis
- Crash analysis
  - o Past 5 years of crash data
  - Incident management





#### Project Overview – Known Environmental Features

- Listed and Eligible Cultural Resources
  - Penns-Brush Valley Historic District (Eligible)
  - Potter Allison Farm (Listed)
- Natural Resources (Wetlands and Streams)
  - Potter Run and Tributaries (CWF)
  - Tributary to Laurel Creek (HQ CWF) eastern terminus
  - Laurel Creek Reservoir is a public drinking water supply
  - Known wetland areas (some EV in water supply area)



#### Project Overview – Known Environmental Features

- Agricultural
  - O Productive Farmland
  - Agricultural Security Areas
- Threatened & Endangered Species
  - Three agencies require additional coordination
- Other Resources / Concerns
  - Possible sinkholes
  - Possible acid producing rock (pyrite)
  - Two State Forests



#### **Project Overview –**

#### Additional Environmental Features

- Field Studies / Data Collection
  - Hazardous Waste
  - Historic / Archaeology
  - Air and Noise
- Existing Databases / Mapping
- Agency Coordination
  - Environmental Concerns
  - Permitting







## **Current Studies** – Environmental Studies







# **Preliminary NEPA Processing Options**

- NEPA Documentation
  - Environmental Assessment (EA)
  - Coordination with FHWA
- Section 4(f) Evaluation
  - Programmatic or Individual To Be
     Determined



#### **Planned Public Involvement**

- Potter Township Meetings
- Centre County MPO Meetings
- Intent to Enter Letters
- Future:
  - o Emergency Service Providers, Township Officials, etc.
  - Quarterly legislative updates
  - ACM updates
  - Public Meetings



### **Anticipated Schedule**

Project Needs

Late Spring 2013

Alternatives

Summer 2013

Environmental Decision

Fall 2013

Design Field View

Fall 2013

Final Design

Winter – Summer 2014

Permitting

Utility Clearance

o Right-of-Way Clearance

Bid Letting

Fall 2014



## **Question & Answer**

